nazka mapps Nicolas Dosselaere BEODay 2014 20 November 2014



www.nazka.be | han@nazka.be | ides@nazka.be | nicolas@nazka.be



@nazka_mapps, @nostalgeo




nazka mapps bvba

- SME started October 2012
- 3 bio-engineers Han Tambuyzer, Ides Bauwens & Nicolas Dosselaere

| together more then 30 years of experience in Earth Observation & (geo)dataanalysis e.g. GMES/Copernicus & thermography

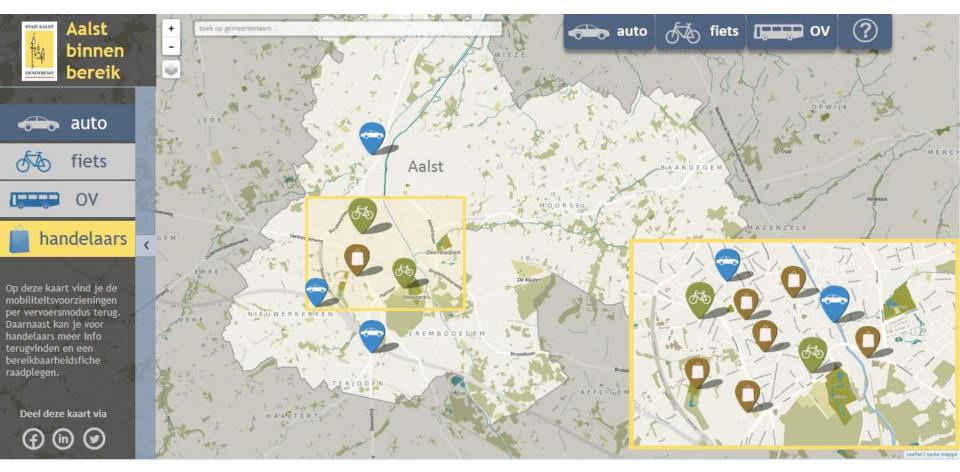
ESA BIC company



mission

- nazka makes smart mapps
- focus on a sustainable and participative society
- emphasis on accessibility, simplicity & user friendliness of our maps

open



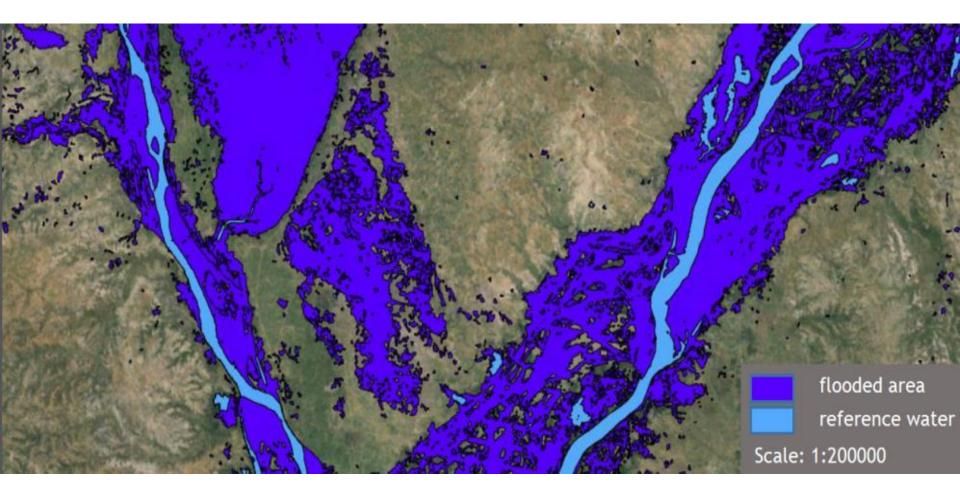
interactive map applications

collect, analyse & convert geographically 'data' into valuable 'knowledge'

use these maps to get maximally your message across ('smart mapps')

keep complexity of data & geo-analysis in the background

"go from 1 map with 1000 functionalities towards 1000 maps with 1 functionality"



VæSSA (www.vaessa.nazka.be)

supports World Bank & Sri Lankan authorities through satellite based EO products in the context of climate risk mitigation

historical flood mapping, LU/LC change, height model & interactive map

VAE programme of ESA



B-Life demonstration phase

"Biological Light Fieldable laboratory for Emergencies"

| integration of EO/GIS technologies: advanced geo-information products for site selection and monitoring

I integrate interactive mapping applications: easily access & editing of filed data on terrain and back-end collection based on geo-location of all new information

- EO and GIS Capacity building
- IAP ARTES 20 programme of ESA



skills & ideas for the future

profile: freelance ICT software engineer (programming in PostGIS, GeoServer, geo-Django, Leaflet, ...)

open for positive cooperation with research bodies, companies, etc.



www.nazka.be | han@nazka.be | nicolas@nazka.be | ides@nazka.be